



# Current Issues in Appraisal and Selection:

What specific aspects of appraisal and selection require more investigation?

# NOAA Archive Perspective

Dan Kowal, Data Administrator, NGDC



# NOAA National Data Centers





# **NESDIS**

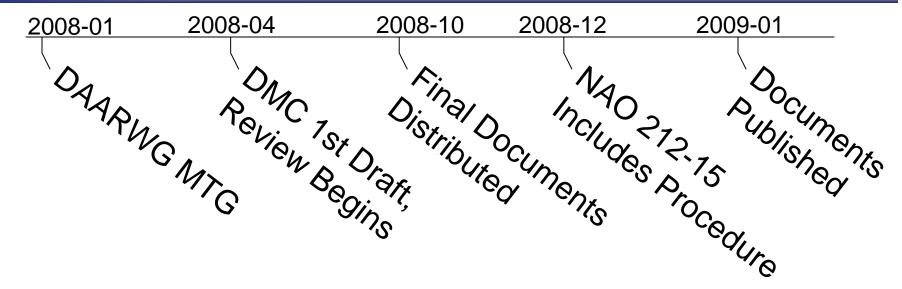












**DAARWG:** Data Archiving and Access Requirements Working Group

Reports to the Science Advisory Board (SAB)

**DMC:** Data Management Committee

Reports to the NOAA Observing Systems Council (NOSC),

a principal advisory body to the NOAA Administrator

NAO 212-15: NOAA Administrative Order on Environmental and Geospatial Data







## **SECTION 3. POLICY**

.04

Decisions within NOAA to retain and preserve environmental and geospatial data and information shall be based upon the procedure and decision process found in "NOAA Procedure for Scientific Records Appraisal and Archive Approval,"...

#### Note:

This provision in the policy no longer exists. However, it is referred to in a more general sense as "Approved Procedural Directives" in Section 4, **Implementation.** 


http://www.corporateservices.noaa.gov/~ames/NAOs/Chap\_212/naos\_212\_15.html




## "What to Archive" Documents



## The Complete Guide



### Informational Brochure

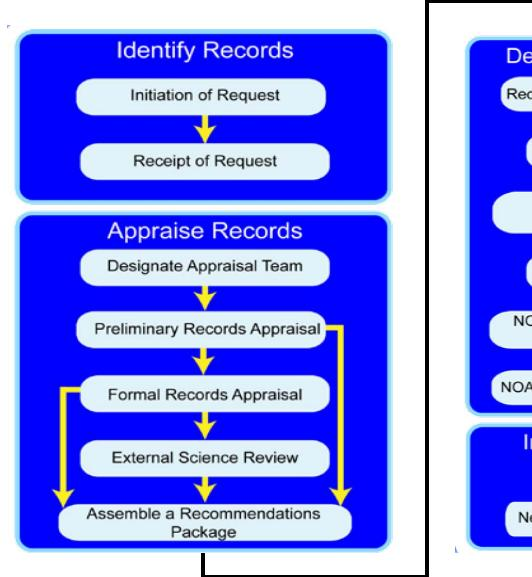


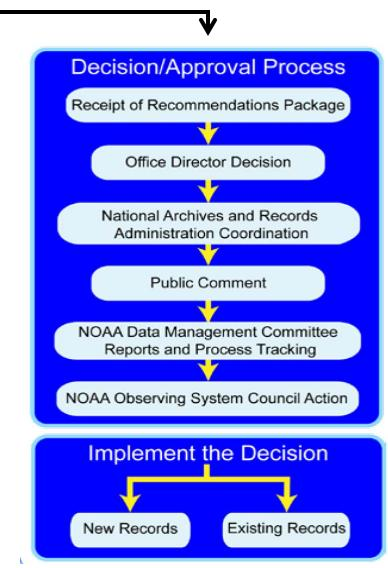
Featured Best Practice at NARA

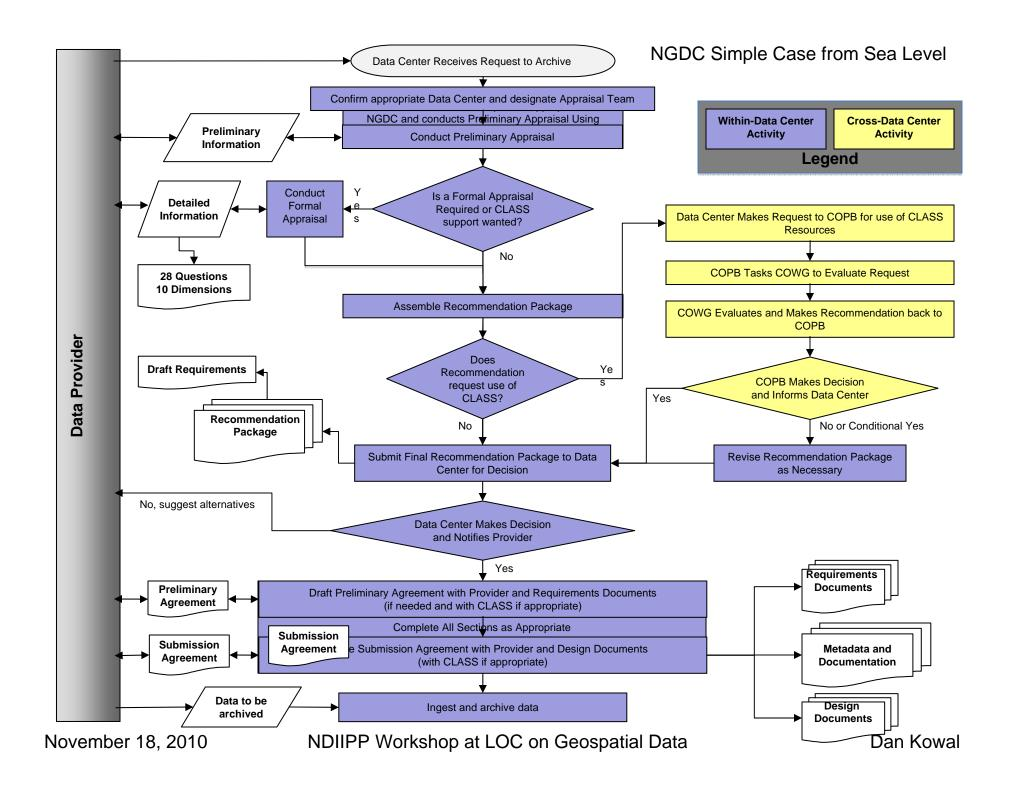
Available at:

www.nosc.noaa.gov/docs/products.html and www.ngdc.noaa.gov/wiki/

## NOAA "What to Archive" Procedure Flow Diagram









# What specific aspects of appraisal and selection require more investigation?



## Identification of Records:

- How is the Procedure being communicated to groups in NOAA?
- Requests coming in where no funding was identified at the outset for archive.
- Past practices of data rescue activities subverting any appraisal assessment.
- Data identified by Users, but not definitely by Providers.
- Impromptu Data Campaigns.
- When domain expertise does not reside at the center.
- Data Center time and resources could be reduced if providers understood what is required for a project prior to engaging a Data Center.
- Consistent tracking of receipt of request in a centralized fashion.



# What specific aspects of appraisal and selection require more investigation?



## Appraisal of Records:

- Assembly of an appraisal team (coordination, timeliness, incentives).
- Lack of resources of assigning a Project Manager per each appraisal
- Time intensiveness to conduct.
- Tool to track the process (It's coming!)
- Enforcement/Accountability.
- Improving cost estimation/Coordinating w/ CLASS.

National Climatic NOAA Satellite and Information Service V **Data Center** National Environmental Satellite, Data, and Information Service (NESDIS) U.S. Department of Commerce DOC > NOAA > NESDIS > NCDC Search Field: Search NCDC ATRAC - Home Login Home Project Status Project Input Introduction The Advanced Tracking and Resource tool for Archive Collections (ATRAC) allows a data provider or other user to submit technical information on a data collection for archiving at a NOAA Data Center without specialized knowledge about Data Center archiving requirements. The system validates, communicates and tracks the progress of a science data archive from the planning phase through the

#### Why Submit Data to a Data Center?

A NOAA Data Center provides long-term stewardship and access to data for various user communities, and insures the preservation of information for use decades into the future.

#### What is a "Data Collection"?

end of archive.

The ATRAC tool is intended to manage information for data collections. A data collection is any "package" of similarly related data products. Some data collections contain only a single data file with its supporting information while other collections may contain thousands of files over an extended period of record. Groups of data that are not related to one another should be submitted separately.

#### **Archive Review and Communication**

Submitting data to a Data Center is a collaborative process between the Data Center and the data provider. A Data Center representative will review the information provided in the ATRAC web forms and ensure that the data submission makes sense, is usable, and is fully documented. A review may result in a request for modifications and additional information for clarification before the data set can be accepted by the Data Center. In order for a Data Center to steward a science data collection for users in the long-term, information to understand the data must be appropriately documented and archived.

#### Help

For help submitting a data collection, see the Support Contact Information or contact the appropriate Data Center representative.



DC > NOAA > NESDIS > NCDC

Search Field:

Search NCDC

## ATRAC - Registered Projects

Edit Profile & Logout 🛃

Home

Project Status

Project Input

### Registered Projects

The projects associated with your user profile are listed in the table below. Click on a title to add information on that project, or select a project to remove it from the system. Visit the ATRAC Registration Page to register a new project.

Title	Producer	Data Center	Registered	Modified
Continuously Operating Reference System (CORS)	NOS>NGS	NGDC	9/22/2010	10/28/2010
Integrated Ocean Drilling Program (IODP)-U.S. Implementing Org.(USIO) Core Data and Images	IODP>TEXAS A&M	NGDC	9/22/2010	10/22/2010
Rolling Deck to Repository (R2R) Program (UNOLS)	UNOLS	NGDC	10/22/2010	10/22/2010
Topographic and Bathymetric LiDAR Data for the Coastal U.S	NOS>CSC	NGDC	9/22/2010	10/22/2010








#### NUAA Satellite and information Service **Data Cente** National Environmental Satellite, Data, and Information Service (NESDIS) U.S. Department of Commerce NOAA > NESDIS > NCDC Search Field: Search N ATRAC - Projects Timeline Home Project Status Project Input Legend eline Overview < < Page 1 of 1 > Resolution: Month urch Project Title Search Sep May Sep Jan 2009 Project Title 2008 2009 2009 AVHRR Pathfinder Atmospheres - Exter...





Login



## "What to Archive": Notes of Interest



### **Exemptions:**

Scientific records that existed within a NOAA archive prior to June 30, 2008 are exempt from this procedure, unless those records require evaluation for potential disposal according to existing NOAA records disposition schedules or do not have a defined disposition schedule.

### Timeline:

The Information Provider will receive, within 30 days of the NOAA Facility's receipt of the request, acknowledgement of the request and the expected duration of the process, which will return a decision to the requester.

#### **Public Comment:**

Any decision that results in a) existing scientific records being removed from a NOAA archive or b) newly acquired scientific records being added to a NOAA archive that have also gone through a formal records appraisal process will be advertised for public comment and appeal by the NOAA Office Director using their Line office's procedure for implementing the "NOAA Policy on Partnership in the Provision of environmental Information."





# What Records are We Talking About?

The four categories covered by this procedure are as follows:

- Original Data
- 2) Synthesized Products
- 3) Hydro-meteorological, Hazardous Chemical Spill, and Space Weather Warnings, Forecasts, and Advisories
- 4) Experimental Products