

Using Viewshare to Create and Share Interfaces to Collections

July 24, 2013 Camille Salas DigPres13

Viewshare is...

a <u>free</u> platform for generating and customizing views (interactive maps, timelines, facets, tag clouds) that allow users to explore digital cultural heritage collections

Viewshare Users/Goal

Archivists, curators, educators, librarians, researchers, and future information professionals are all looking to better understand and expand access to digital collections

Main Idea

Digital cultural heritage collections include temporal, locative, and categorical data, that could be tapped to better dynamically interact with and understand those collections

Data in a spreadsheet...

	file Edit <u>V</u> iew Insert Form 출 属 💪 🎒 🔼 🍣 🚉		Ado <u>b</u> e PDF		Type a question for hi		
	🗃 🖫 🖪 🗐 🐧 👺 🛍 l						
		🐰 🖺 + 🌖 + 🥦 Σ + 🛧	100% 🔻	• 🕡 🚆 Arial 🔻 10 🕶	B I <u>U</u> ≣ ≣ ≣ ⊞ ∰ ⊞		
ħ.	Z						
A1 ▼ fk Name							
	А	В	С	D	Е		
	ame	City and State	Related Date	•	Category		
2 G	unston Hall, Home of George	Gunston Hall, Virginia	1755	Built between 1755 and 1759, Gunston	Famous Residences		
3 M	lount Vernon's Piazza	Mount Vernon, VA	1674	Home to George Washington for more t	Famous Residences		
4 W	Voodlawn Plantation	Alexandria, Virginia	1800	Built between 1800 and 1805, W	Famous Residences		
5 S	ully Plantation	Sully Plantation, Virginia	1794	Richard Bland built Sully Plantation	Famous Residences		
6 TI	he Episcopal Rectory	City of Fairfax, Virginia	1863	These two cards show the same	Famous Residences, Military History		
7 C	ol. Marr. Confederate Monum	City of Fairfax, Virginia	1904	Dedicated in 1904, the Marr Mor	Military History		
8 C	amp A.A Humphreys: Pitchir	Fort Belvoir, Virginia	1918	Camp A. A. Humphrey's was qui	Military History		
9 G	reetings From Herndon	Herndon, Virginia	1879	Incorporated in 1879, the Town of	Townscapes		
10 F	airfax County Courthouse, Es	City of Fairfax, Virginia	1799	The original Fairfax County Cour	Townscapes, Military History		
11 M	lain Street, Fairfax	City of Fairfax, Virginia	1900	The City of Fairfax's Main Street	Townscapes, Transportation		
12 0	ld Dominion Station, Vienna	Vienna, VA	1882	The Old Dominion Station in Viel	Townscapes, Transportation		
13 S	even Corners Market	Seven Corners, Falls Church, V.	1920	The Seven Corners area's name	Townscapes		
14 0	ccoquan Bridge	Occoquan, VA	1804	The Occoquan Bridge connects	Townscapes, Transportation		
15 A	rial View of Reston, Gulf Res	Reston, VA	1970	Established on April 20, 1964 the	Townscapes		
16 G	reat Falls National Park	Great Falls, Virginia	1930	Great Falls became a National F	Recreation		
17 G	reetings from Accotink, C. T.	Accotink, Virginia	1912	The United States Federal Gove	Recreation		
18 M	leet Me At Colvin Run	Colvin Run, Virginia	1890	For much of the history of the Co	Recreation, Transportation		
19 V	ïenna Inn	Vienna, VA	1960	Located on Maple Avenue in Vie	Recreation, Townscapes		
20 D	ulles International Airport	Dulles, VA	1962	Dedicated by President John F.	Recreation, Transportation		
21 P	ohick Church	Pohick, Fairfax, VA		The Pohick Church has its roots			
22 M	1ethodist Church, Herndon VA	Herndon, Virginia	1857	Herndon's Methodist Church beg	Places of Worship		
23 T	hree Views of Clifton	clifton, fairfax county, virginia	1902	This card shows three views of Clifton:	Townscapes		



History of Fairfax County in Postcards

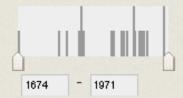
An ephemeral view of county history

Created by trow on Feb. 29, 2012 and based on the va-postcards data set.

Inspect | Embed

This is a view of a set of Postcards from Fairfax County Virginia I created with Viewshare. I created it from this very simple spreadsheet.

Related Date



Search

Famous Residences Military History Places of Worship Recreation Townscapes Transportation

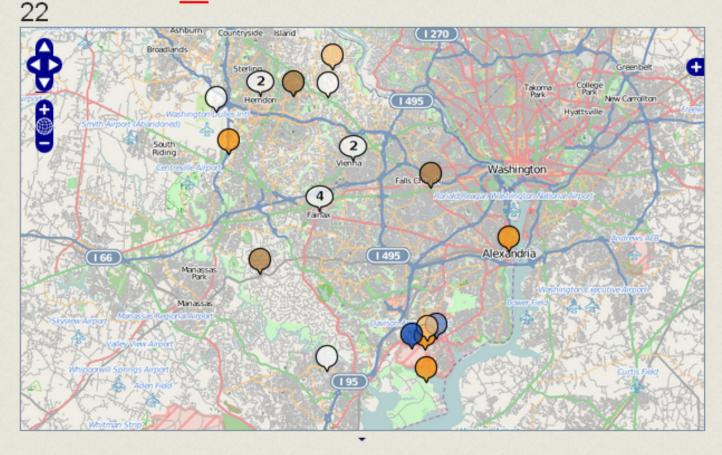
Name

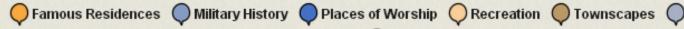
 Arial View of Reston, Gulf Reston Photo, c1970


 Camp A.A. Humphreys: Pitching

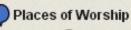


MAP • GALLERY • FULL LIST VIEW • TIMELINE • PIE CHART











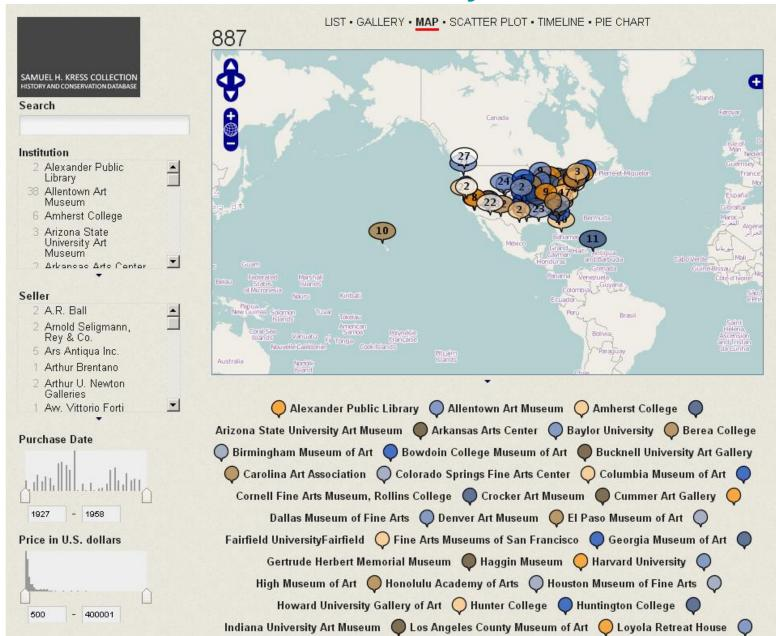








National Gallery of Art



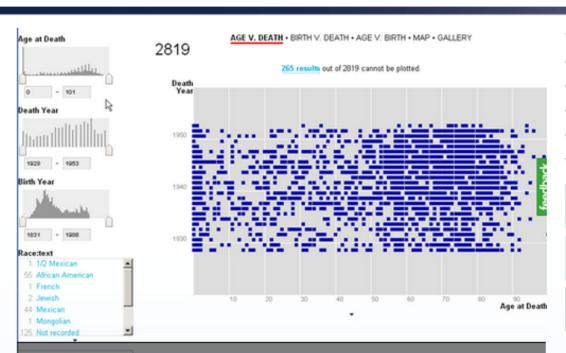




Users

Data

Views



Viewshare is a free platform for generating and customizing views (interactive maps, timelines, facets, tag clouds) that allow users to experience your digital collections.

Request Free Account

Watch Screencast

Get Started

000

BEnhance digital collections with visualizations of historical data.



Import Collections	Generate Views	Embed and Share	
Ingest collections from spreadsheets or MODS records. Upload from your desktop or import them from a URL.	Generate distinct interactive visual interfaces to your digital collections, including maps and timelines , and sophisticated faceted navigation .	Just copy-paste to o interface in any web users with novel and explore your content	

ste to embed your ny webpage. Provide your vel and intuitive ways to ontent

Create Your View in a Few Steps

1) Select a format for importing collection data; adjust and augment your data accordingly

2) Build views of galleries, maps, timelines, and word clouds

3) Embed your view to share with others!

Multiple Options for Import

Load Your Data



Simple Spreadsheets

Simple rectangular spreadsheets in CSV or Microsoft Excel format.

From the web From a file on your computer



XML MODS file

An XML file conforming to the Metadata Object Description Schema (MODS) schema.

From the web From a file on your computer



JSON data

Data collections represented within a JSON list.

From the web



OAI Open Archives Initiative end point (Beta)

The Open Archives Initiative develops and promotes interoperability standards that aim to facilitate the efficient dissemination of content.



A ContentDM database (Beta)

Digital Collection Management Software from OCLC.

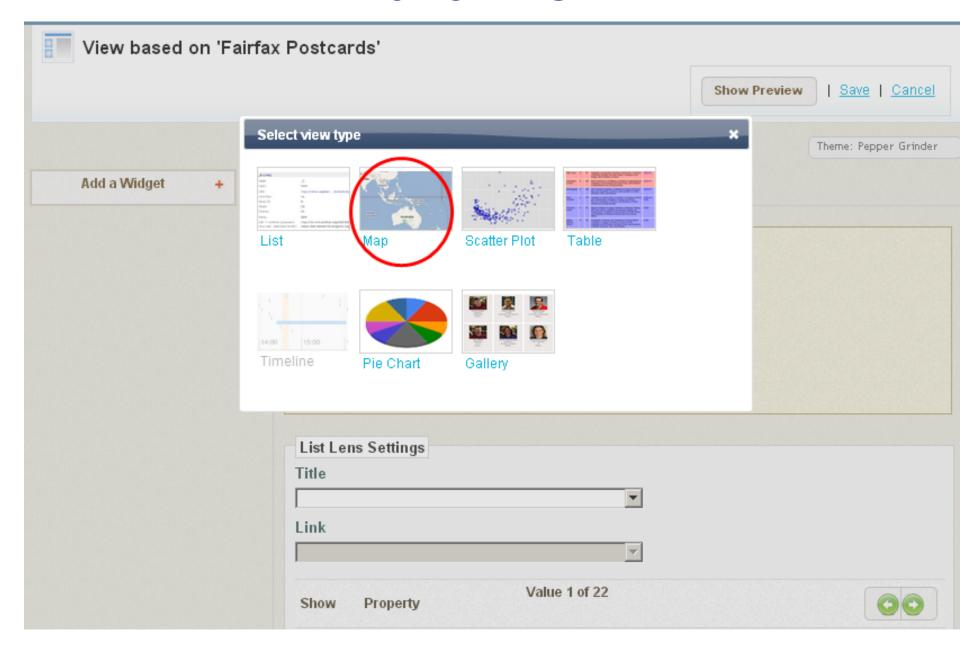
Adjust and Augment Data



Tip: If you want to view your data on a Map you need latitude, longitude information. If your data includes lat/long information modify the type for this field to "location". If you do not have lat/long data, you can augment your data by specifying which fields (e.g. city, state, zip) to generate such information (click "Add+" button next to the Field Name in the top banner).



Build View

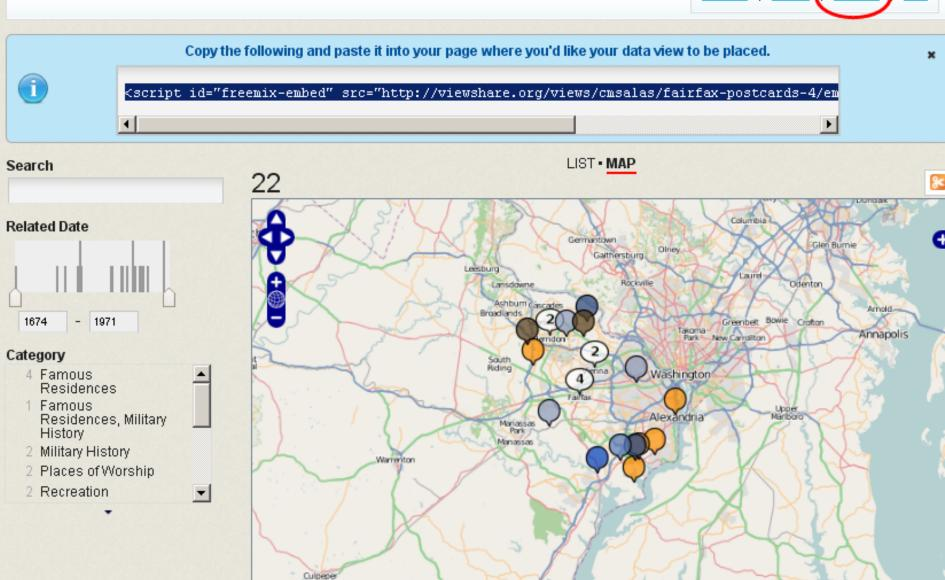




This is a set of postcards depicting historic locations in Fairfax County, Virginia.

Created by cmsalas on June 4, 2013 and based on the Fairfax Postcards data set.





Stafford

Embedded View



Cason Monk-Metcalf Funeral Directors Digital Archives & Collections



Digital Collections Home	Browse This Collection	Cason Monk-Metcalf Funeral Directors	Digitization @ ETRC	Favorites ? Help
Search		Search Advanced Search		

About this collection

Cason Monk-Metcalf Funeral Directors started in the last decade of the 1800s and was incorporated in 1906 as Cason Monk & Co. The original owners were D.K. Cason, R.C. Monk, Edwin Gaston Jr., and Boutin Cason. They ran their funeral business above the Cason Monk Hardware Store on Main St. in Nacogdoches, TX. In 1947 the company acquired and moved into Branch Patton's house on Mound St. where it remained until 1986. At that time Cason Monk & Co. merged with Oakley Metcalf Funeral Home and relocated to its current location on North Street across from Sunset Cemetery. The funeral home is currently operated by Dignity Memorial. Volumes will be added to the digital collection as completed and the original records remain in the custody and care of Cason Monk-Metcalf Funeral Directors. Once completed, the collection will consist of over 100 volumes starting in 1900 of historic funeral records from the two businesses.

The 1900 through 1929 volumes include the following information and are searchable to name of deceased.

- · Name of deceased
- · Who ordered the burial
- Age of deceased
- Cause of death
- . Date of death & burial
- · Costs associated with burial

The later volumes include the following information; however, not all records are complete. The records are searchable by name of deceased, race, physician's last name, cause & date of death, occupation, religion, parents' name and burial place.

- . Name, age, date of birth and race of deceased
- Marital status, religion and occupation of deceased
- Where the deceased lived, died and was buried.
- · Deceased parents' name
- · Cause and date of death
- . Where and when the funeral service was held.
- . The name of the clergyman who performed the service and where he lived.
- . The name of the certifying physician and where he lived.
- . Any costs assoicated with the funeral including type of casket, clothes, embalming and flowers.

Location of Burials



Viewshare Online Resources

- User Guide
 - http://viewshare.org/about/userguide/
- LibGuide
 - http://libraryschool.libguidescms.com/Viewshare
- The Signal Library of Congress blog
 - http://blogs.loc.gov/digitalpreservation/

Sign up for an account today at Viewshare.org



Questions? Contact Camille Salas csal@loc.gov